



Julia Boike

MOSES

Modular Observation Solutions for Earth Systems

Events and Trends: Impact of Disturbances on Earth Systems

Alfred Wegener Institute for Polar and Marine Research

Potsdam Germany

















HelmholtzZentrum münchen
Deutsches Forschungszentrum für Gesundheit und Umwelt

Helmholtz-Gemeinschaft - Forschungsbereich Erde und Umwelt

Scientific Case

Overarching Research Question

Interactions of short-term EVENTS and long-term TRENDS

Events

- Heatwaves
- Hydrologic Extremes
- Ocean Eddies
- > Thaw Events Permafrost

Event-driven Observation Concept

Captures processes and impacts by an "event chain" approach

Evaluation Concept EVENTS & TRENDS

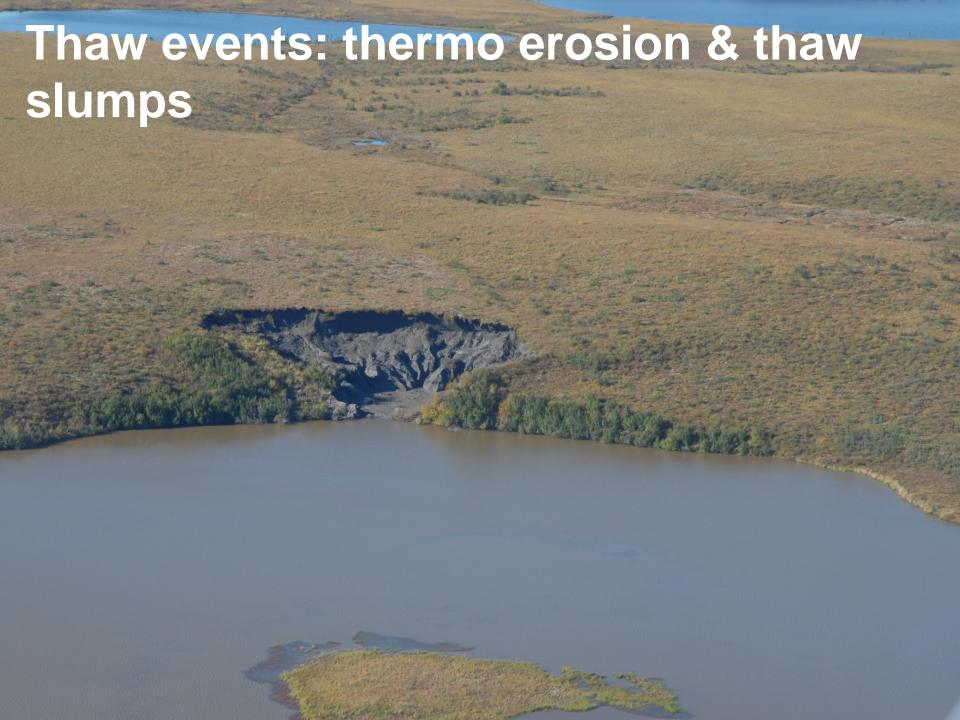
Integrates MOSES event data into large-scale and long-term monitoring networks which serve as reference systems

THAW EVENTS: BATAGAIKA



http://www.bbc.com/earth/story/20170223-in-siberia-there-is-a-huge-crater-and-it-is-getting-bigger





MOSES Reference Systems

Helmholtz Observatories: Cape Verde, COSYNA, Lena River Delta, TERENO

- Central sites for MOSES implementation phase
- > Target areas for MOSES operation phase

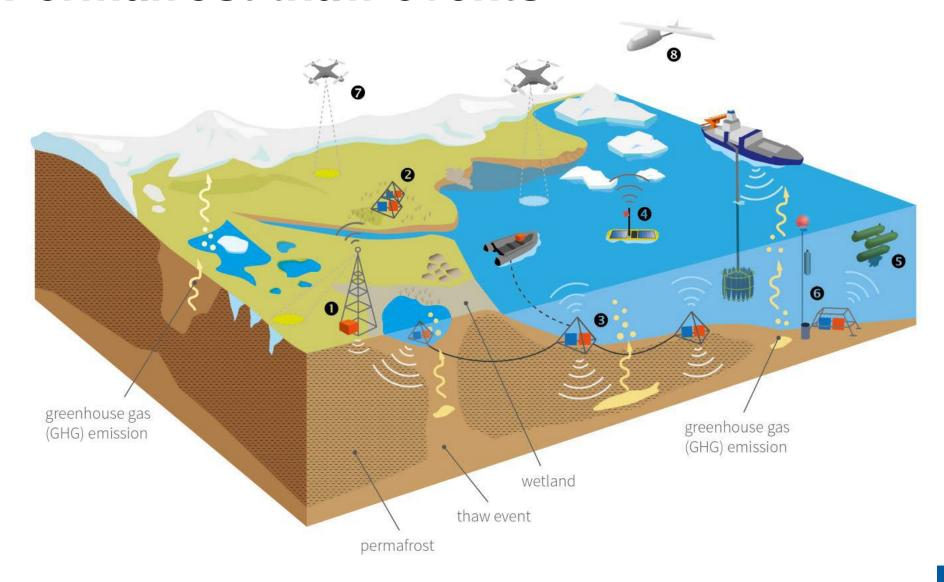
International Monitoring Networks: ICOS, FLUXNET, LTER, EuroGOOS, ...

- Long-term monitoring data
- Target areas for MOSES operation phase
- > MOSES extends and complements the existing observation capabilities by event-oriented observation systems

Satellite Missions: MODIS, Sentinels, EnMAP, GRACE-FO, TANDEM-L, ...

- Large scale monitoring data
- Multi-parameter monitoring data
- ACROSS + HGF Alliance "Remote Sensing" link in-situ with satellite data

MOSES infrastructure-Permafrost thaw events



MOBILE INSTRUMENTS

- GFZ-1: GHG flux measuremens using UAV
- GFZ-2: Development of mobile autonomous passive seismic sensor platform (aquatic and land)
- GEOMAR: WaveGlider, AUVs
- FZ Jülich:
 - GHG: 2 x Picarro G2508 N₂O, CH₄, CO₂, NH₃, H₂O Analyzer, N₂O
 - Isotopes: Aerodyne N₂O Isotopic Monitor or Picarro G5131
 - Miniaturization of N₂O & CH₄ isotopic analyzers
 - Trailer for mobile terrestrial system measurements
- AWI: GPS subsidence units, drone for aerial imaging (SfM), terrestrial and aquatic sensors (physical state, permafrost subsidence, GHG concentrations)

Total Funding

- 28 Mio. €, 8 centres + DLR, 5 years for implementation
- ~ 1 Mio.€, AWI permafrost

MOSES Goals

societal

- Improve early warning and direct actions
- Improve forecasts and scenarios on Global Change

building capacity

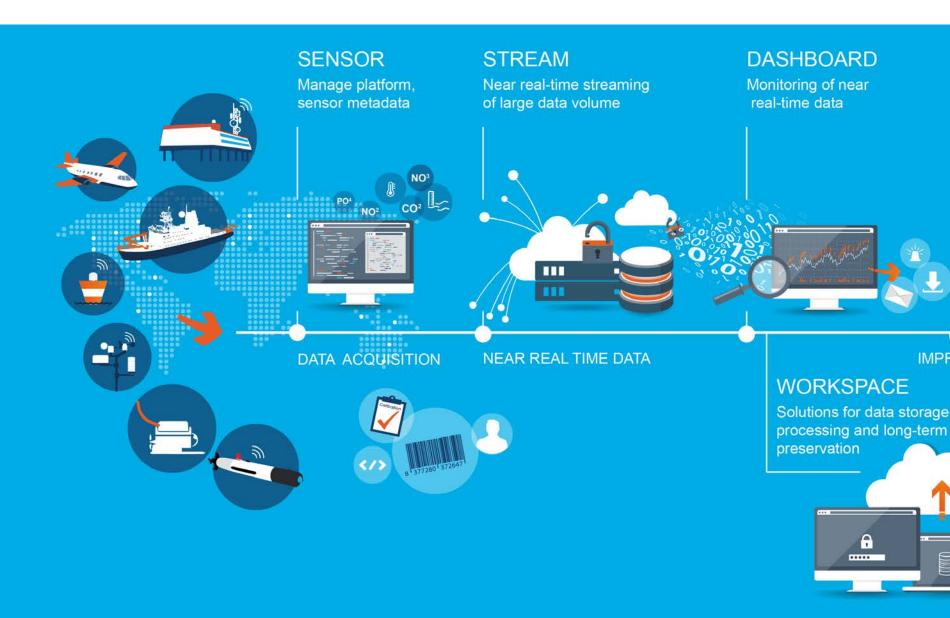
Offer a transdisciplinary and cutting edge research infrastructure

technical and scientific

- Implement a novel observation system for dynamic events: highly mobile, flexible, high resolution, along and across compartments
- Complement and extend the existing international monitoring networks
- Improve process knowledge: Impacts auf distinct events on regional to global Earth- and Environment development
- Improve models and forecasts: Integration of highly dynamic events and their feedbacks in Earth System Modelling

DATA FLOW FRAMEWORK





DATA FLOW FRAMEWORK



DASHBOARD

Monitoring of near real-time data

ANALYSIS

Data viewing and analysis solutions; Map-based visualization services

PORTAL

One-stop-shop framework Interoperability services



WORKSPACE Solutions for data storage, processing and long-term preservation STORAGE ARCHIVE

a

REPOSITORIES

Data and data products Publications, presentations, field reports



Timetable

Project duration: 2017-2021

2018: Expedition NWT/Mackenzie; use new road (Inuvik → Tuktoyaktuk) for access to areas and testing of sensors

2020: Lena River Expedition

Challenge: Finding money for research on the data!

