## A real Big Data challenge for Arctic research Quantifying Permafrost Thaw and Landscape Hydrology with Graph Theory

**T. Rettelbach**, C. Witharana, A. Liljedahl, M. Langer, I. Nitze, J.-C. Freytag, and G. Grosse

## BACKGROUND

- Large fraction of the lowland permafrost ecosystem characterized by ice-wedge polygons.
- Surface water can accumulate and flow in troughs between polygons.
- Microtopography and topology of trough network determine hydrological drainage patterns.
- Ice-wedge degradation promotes increased network connectivity and thus alters hydrological properties from the sub-meter to the landscape scales.



Monitoring polygon network evolution is important for understanding the transition of permafrost ecosystems under a warming climate.

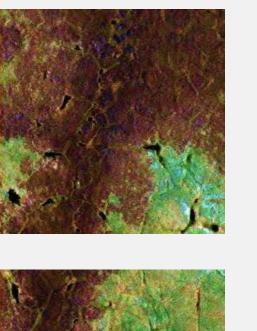


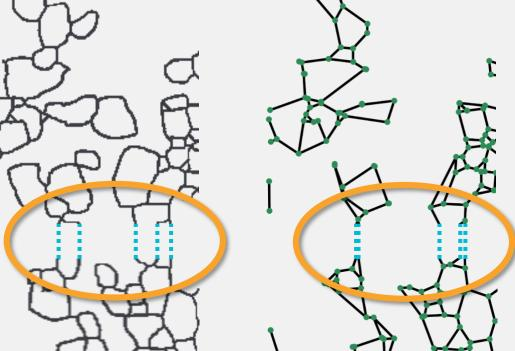
trettelback

Polygonal ice-wedge landscape with water accumulation in troughs.

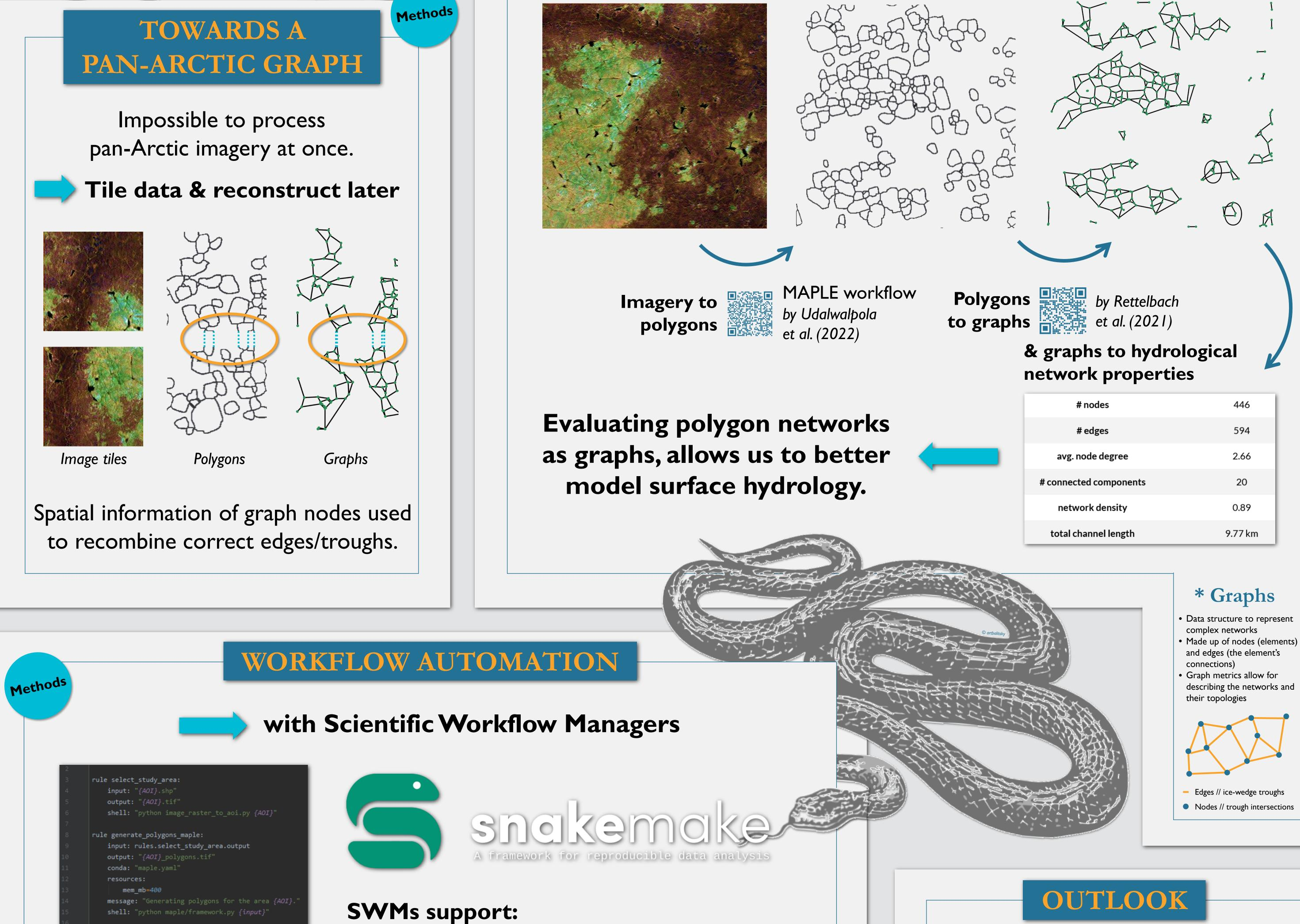








## **REPRESENTING POLYGONS AS GRAPHS \***



rule build\_graphs: input: rules.generate\_polygons\_maple.output output: "{AOI}\_graph.edgelist" threads: 8 shell: "python polygons\_to\_graphs.py {input}"

rule combine\_graphs: input: "{}\_graph.edgelist" output: "pan-arctic\_graph.edgelist" shell: "python combine\_multiple\_graphs.py {input}'

💲 snakemake alaska.shp

• Multiple executions on lists of datasets.

- Parallelism of computation.
- Execution on diversity of platforms.
- Awareness of previous runs.
- Extended logging and tracing of errors.

With SWMs, we achieve automation, scalability, portability, readability, traceability, and documentation of our big geodata analysis. With a pan-Arctic graph, we aim for a comprehensive assessment of the hydrological network in icerich permafrost landscapes.

Geogram

Liljedahl, A. K., Boike, J., Daanen, R. P., Fedorov, A. N., Frost, G. V., Grosse, G., ... & Zona, D. (2016). Pan-Arctic ice-wedge degradation in warming permafrost and its influence on tundra hydrology. Nature Geoscience, 9(4), 312-318.

Rettelbach, T., Langer, M., Nitze, I., Jones, B., Helm, V., Freytag, J. C., & Grosse, G. (2021). A Quantitative Graph-Based Approach to Monitoring Ice-Wedge Trough Dynamics in Polygonal Permafrost Landscapes. Remote Sensing, 13(16), 3098.

Udawalpola, M. R., Hasan, A., Liljedahl, A., Soliman, A., Terstriep, J., & Witharana, C. (2022). An Optimal GeoAl Workflow for Pan-Arctic mafrost Feature Detection from High-Resolution Satellite Imagery. Photogrammetric Engineering & Remote Sensing, 88(3), 181-188.

